



# Jefferson High School Modernization

TOWN HALL MEETING 11.02.2022





## **AGENDA**

- Land Acknowledgement & Anti-Oppression Statement
- JHS Engagement Update
- Overview of Previous CPC Meetings
- Strategies & Goals for Today's CPC 6 Meeting
- Harriet Tubman Middle School Relocation Project Update
- Project Team Update





# Land Acknowledgement and Anti-Oppression Statement

At PPS we strive to strengthen our relationships with the Native community and Native Nations. A symbol of this commitment is a land acknowledgment. These statements bring visibility to the first peoples of our collective home. This statement is meant to provide information and context while also encouraging all of us to reflect on our current day relationship with Native people and Native experiences.

We acknowledge that we live, work and play on the traditional land of the Chinook, Clackamas, Kalapuya, Multnomah, Wasco, Kathlamet, Tualatin, Molalla. We also know that many other tribes made their homes along the Columbia and Willamette Rivers. We honor their history and acknowledge the sacrifices they made.

Let us also acknowledge the robust present-day federally recognized tribes of this area; the Grande Ronde, Siletz and Cowlitz. In addition, I would like to acknowledge the Chinook Nation, who has been seeking federal recognition for many years.

The urban Indian community is made up of tribal diversity that originates from around the country representing 400 tribes. The urban Indian community has a vivid history, made up of people whose journeys have brought them to Portland by ways of forced displacement or seeking more opportunities.





# Land Acknowledgement and Anti - Oppression Statement

Today, these tribes and communities celebrate their heritage, showing resilience and tenacity that would be greatly admired by their ancestors.

Within Portland Public Schools today we serve students and families representing more than 150 different tribal nations within our education system. It is our obligation to teach accurate information, past and present, about the impact of colonization on our students, all students today and make visible the multitude of Native families and many diverse ways Native communities and families are living in the present.

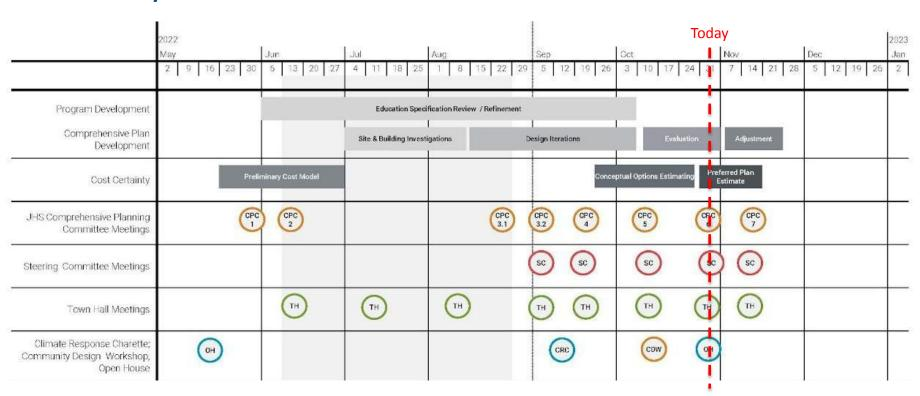
We encourage every person to reflect on their own history; understand the history of colonization and genocide; and support Indigenous sovereignty, priorities, and actions. This acknowledgment is one step that we can take to improve our support of Indigenous communities in the area.

In addition to acknowledging the land and those that have been here since time began, we must also remember our stolen siblings from Africa whose labor built the vast wealth of this country. These two communities and the atrocities committed against them are intrinsically intertwined due to our existence within a white supremacist world. Everything we have is due to stolen land and stolen labor, and every system and institution that impacts our lives is built upon this legacy. It is our job to speak that truth into spaces so that we can begin to heal.





## **PLANNING / ENGAGEMENT SCHEDULE**



TH & CPC 5 WED 10/12/22

COMMUNITY **FACILITIES & OPERATIONS** SAT 10/15/22

WORKSHOP

BOARD **BOARD** MEETING **MEETING** WED 10/19/22 TUES 10/25/22 TUES 11/1/22

TH & CPC 6 WED 11/2/22

STEERING COMMITTEE WED 11/9/22

**OPEN** HOUSE DATE: TBD

TH & CPC 7 MEETING WED 11/16/22 TUES 11/15/22

STEERING COMMITTEE WED 11/30/22

**FACILITIES & OPERATIONS** DATE: TBD

BAC BOARD MEETING SUBMISSION DATE: TBD 12/1/22

BOARD MEETING TUES 12/13/22





## **ENGAGEMENT OPPORTUNITIES**

# **OPEN HOUSE**

# SAVE THE DATE!

Wednesday, November 16th Time: 4:00 PM - 8:00 PM

This **Open House** will precede the final CPC meeting and be the final presentation to the community before submission to the Board for approval.

## **Student Engagement**

Ongoing in-class Workshops with the Jefferson

Leadership Classes and Student Organizations

# DESIGN ADVISORY GROUP

RECRUITMENT WILL BEGIN SOON!





## **ENGAGEMENT UPDATE**

### **Community Outreach**

- 35 community engagement activities
- 2 focus groups
- 4 one on one or small group
- 12 stakeholder engagement
- 8 student engagement

- 4 cpc meetings
- 5 town halls
- 1 open house
- 1 sustainability mtg
- 1 design justice mtg







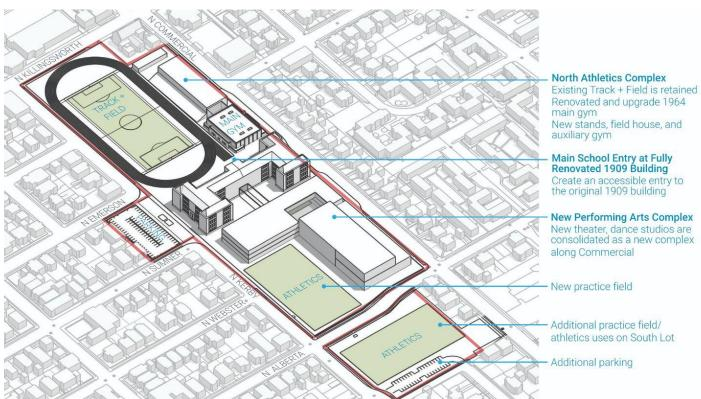
## **ENGAGEMENT UPDATE - EMERGING THEMES**







**DESIGN CONCEPTS: RETAIN 1909** 



## Renovate1909 building and add new additions

- Fully renovate 1909 main building and 1964 main gym
- New athletics center on the north with renovated Track and Field
- Temporary on-site school required during construction

#### DISRUPTIONS

#### Minimal to Athletics

- Maintain use of Track + Field and main gym
- Use new auxiliary gym while Main Gym is being renovated in Phase 2
- No practice field use until end of Phase 2

#### Significant to Academics

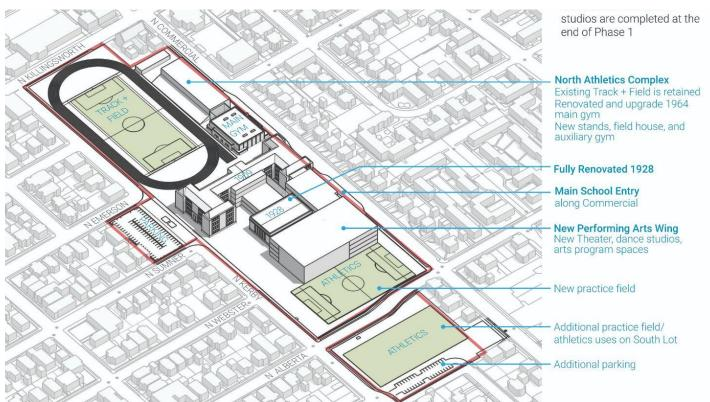
- Students stay in existing classrooms during Phase 1
- Classes are in portable classrooms on South Lot until end of Phase 2

#### Minimal to Performing Arts

 Existing theater stays operational until new theater is completed at the end of Phase 1



**DESIGN CONCEPTS: RETAIN 1909 + 1928** 



#### Renovate1909 + 1928 buildings and add new additions

- Full renovate1909 main building, 1928 building and 1964 main gym
- New athletics center on the north with renovated Track and Field
- Temporary on-site school required during construction

#### DISRUPTIONS

#### Minimal to Athletics

- Maintain use of Track + Field and Main Gym
- Use new auxiliary gym while Main Gym is being renovated in Phase 2
- No practice field use until end of Phase 2

#### Significant to Academics

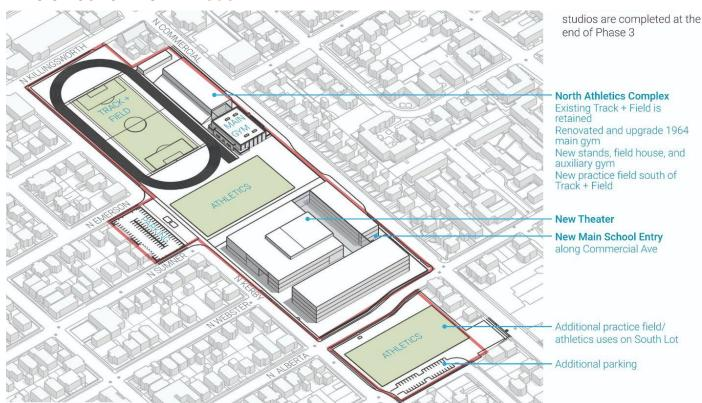
- Students stay in existing classrooms during Phase 1
- Classes are in portable classrooms on South Lot until end of Phase 2

#### Minimal to Performing Arts

 Existing theater stays operational until new theater is completed at the end of Phase 1



**DESIGN CONCEPTS: NEW SOUTH** 



#### Full replacement school

- Fully renovate 1964 Main Gym on the north with renovated Track and Field to create new athletic center
- Create street presence along Alberta Street
- Students stay in existing spaces during construction

#### DISRUPTIONS

#### Minimal to Athletics

- Maintain use of Track + Field and Main Gym
- Use new auxiliary gym while Main Gym is being renovated in Phase 2
- Practice field use is on South Lot until end of Phase 2

#### Minimal to Academics

- Students stay in existing classrooms during Phase 1 construction that includes new classroom wing along Alberta
- Moves into new classrooms at the end of Phase 1

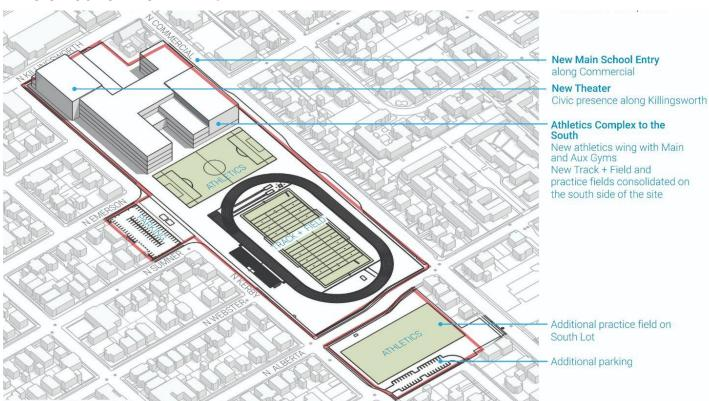
#### Minimal to Performing Arts

 Existing theater stays operational until new theater is completed at the end of Phase 1





**DESIGN CONCEPTS: NEW NORTH** 



### Full replacement school

- None of the existing buildings are retained
- Create street presence along Killingsworth
- This option keeps students in existing spaces during construction
- Fastest project delivery schedule

#### DISRUPTIONS

### Significant to Athletics

- Track + Field and Main Gym will be demolished in phase 1
- Athletics games and some practice will need to swing off site
- South fields and South Lot could be use for practice

#### Minimal to Academics

- Students stay in existing classrooms while new school is constructed
- Moves into new building at the end of Phase 1

#### Minimal to Performing Arts

 Existing theater stays operational until new theater is completed



**DESIGN CONCEPTS: SURVEY RANKING** 



## JHS Site Planning Approach Options Survey Poll

Hello

The planning process for the modernization of JHS is underway. In an initial step in determining the future of JHS, the design team created four different site planning approaches; two in which includes renovations of existing building(s) with new additions and two options that create a new main school building.

These options are a WORK IN PROGRESS and will continue to evolve based on feedback from community engagement and student activities, PPS leadership, staff, and Office of School Modernization (OSM) review. The disruptions to Athletics, Academics, and Performing Arts are being reviewed by PPS in the next few weeks. These discussions could impact the feasibility of any of these options. We will share back out the results of these discussions soon.

Your voice now will help inform the development of these options. We would appreciate your input by using this form to rank ALL the options, as well as filling out the demographic information (which we highly encourage but is optional).

If you would like to understand each option more with phasing, we have slides narrating the key features of each option that you can listen

to here: https://docs.google.com/presentation/d/1S8GXjP-DziARwf09nloZtCl2uexza5VY5TlcY6X-7eM/edit?usp=sharing

(\*Note: once you open the link, put it in 'Slideshow' mode and the narration will come on automatically, and then just click on each slide when the narration is complete to advance to the next slides)

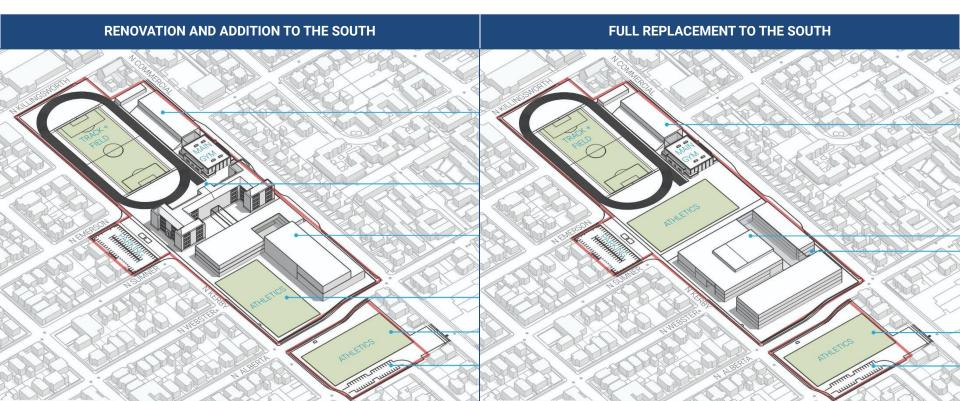
Thanks in advance you for your time!

NARRATED SLIDE
PRESENTATION OF
JEFFERSON HS
OPTIONS



## STRATEGIES & GOALS FOR TODAY'S CPC MEETING: CPC 6

TWO OPTIONS: RETAIN 1909 NEW SOUTH

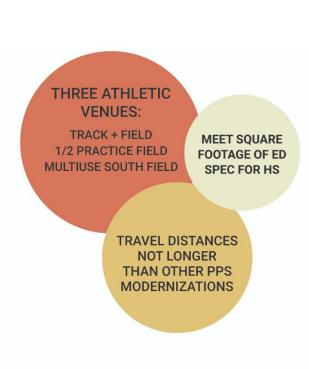






## STRATEGIES & GOALS FOR TODAY'S CPC MEETING: CPC 6

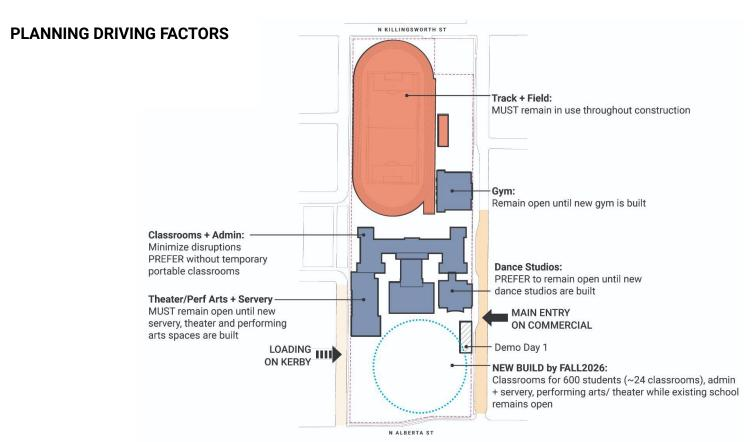
### PLANNING DRIVING FACTORS







## STRATEGIES & GOALS FOR TODAY'S CPC MEETING: CPC 6





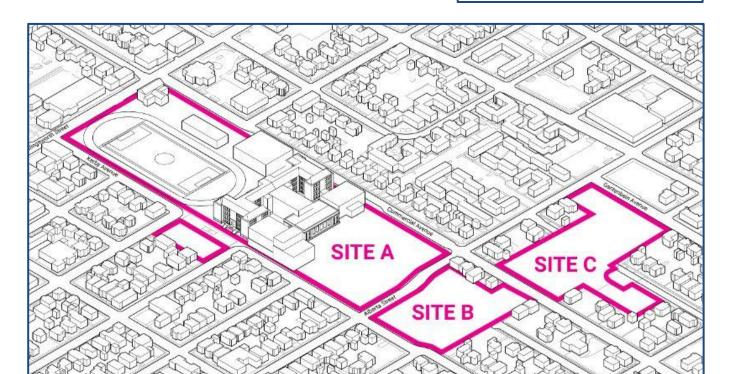
## HARRIET TUBMAN MS UPDATE

IMPACTS TO JEFFERSON HIGH SCHOOL PLANNING

SITE A: Jefferson - MAIN LOT

SITE B: Jefferson - SOUTH LOT

SITE C: HUMBOLDT/KAIROS







**Full Analysis Here**:

## HARRIET TUBMAN MS UPDATE SITE A: Jefferson - MAIN LOT OPTION 1

**JHS Trade Offs** 

Loss of multiple fields: Baseball/Softball

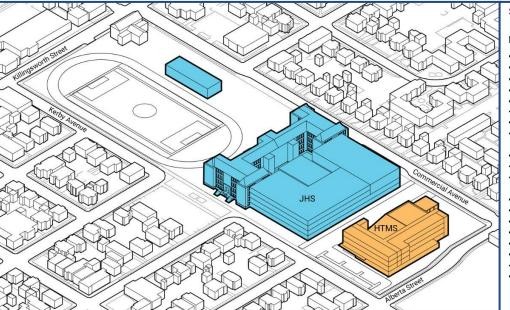
**Practice Field Tennis Courts**  **HTMS Trade Offs** 

Loss of multiple fields: Softball Field

**Covered Outdoor Play** 

Playfield is across a street

Weakest separation of HS & MS - separated only by shared public access/bus drop off area Proximity creates challenges for loading, arrival, & departure logistics

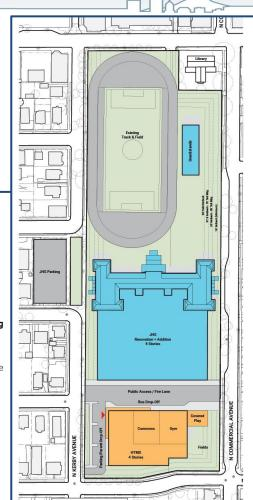


#### SITE PROGRAM

NOTE: bold items included in option

- Track & Field (JHS)
- Football (JHS)
- Baseball / Softball (JHS)
- Practice Field (JHS) Tennis Courts (JHS)
- Softball Field (MS)
- Soccer Field (JHS on football field)
- Play / practice for baseball, soccer, and running **trail** (running trail around south lot perimeter)
- Covered Outdoor Play Area (MS)
- No conflict with Site Utilities or easement
- Maintains separation of high school and middle school
- Service Loading (HTMS at bus drop off)
- Meets Setbacks building
- On-Site Bus Loop (MS 5 buses)
- On-Site Parent Drop-Off (MS)
- On-Site Parking (MS 26 stalls)
- Fire Access (MS)
- Meets Setbacks playfields to not
- Site development aligns with neighborhood context

(alignment of drives to adj. streets)



## HARRIET TUBMAN MS UPDATE SITE A: Jefferson - MAIN LOT OPTION 2

**JHS Trade Offs** 

Loss of multiple fields: Baseball/Softball

**Practice Fields Tennis Courts** 

**LOSS OF ORIGINAL 1909 BUILDING** 

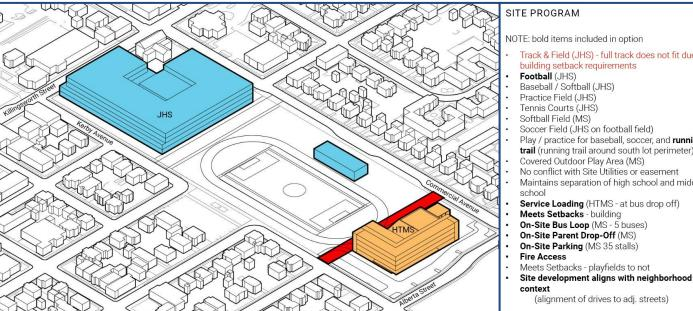
**HTMS Trade Offs** 

Loss of multiple fields: Softball Field

**Covered Outdoor Play** 

Playfield is across a street

Better separation of HS & MS - separated by track & field but still on the same site

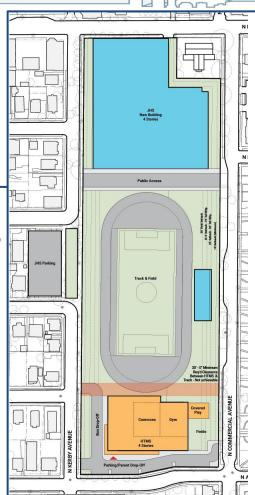




Track & Field (JHS) - full track does not fit due to

Play / practice for baseball, soccer, and running **trail** (running trail around south lot perimeter)

Maintains separation of high school and middle





## HARRIET TUBMAN MS UPDATE SITE B: Jefferson - SOUTH LOT

**JHS Trade Offs** 

Loss of multiple fields: Baseball/Softball

Practice Fields Tennis Courts **HTMS Trade Offs** 

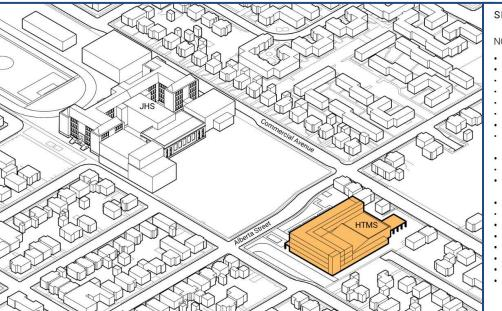
Easement disallows maximum buildout of land Site Constraints may not allow for full MS program

Loss of multiple fields: Softball Field

Play field

Other fields across a street

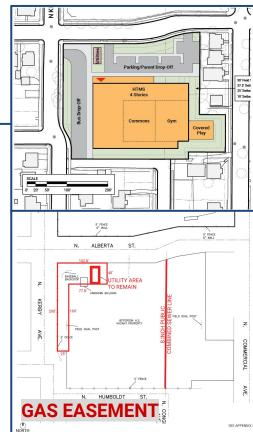
Stronger separation of HS & MS - separated by field and street



#### SITE PROGRAM

NOTE: bold items included in option

- Track & Field (JHS)
- Football (JHS)
- Baseball / Softball (JHS)
- Practice Field (JHS)
- Tennis Courts (JHS)
- Softball Field (MS)
- Soccer Field (JHS on football field)
- Play / practice for baseball, soccer, and running trail (running trail around south lot perimeter)
- Covered Outdoor Play Area (MS)
- · No known conflict with Site Utility easement
- Maintains separation of high school and middle school
- Loading (JHS)
- Meets Setbacks building
- On-Site Bus Loop (MS 5 buses)
- On-Site Parent Drop-Off (MS)
- On-Site Parking (MS 35 stalls)
- Fire Access
- · Meets Setbacks site
- Site development aligns with neighborhood context





## HARRIET TUBMAN MS UPDATE SITE C: HUMBOLDT/KAIROS

**JHS Trade Offs** 

Loss of multiple fields: Baseball/Softball

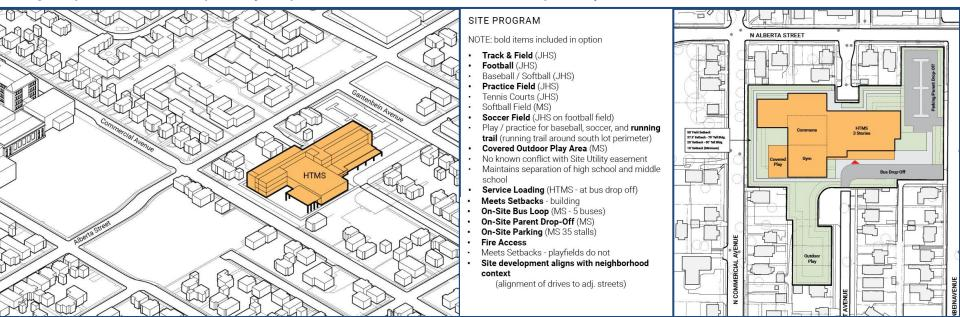
**Tennis Courts** 

**HTMS Trade Offs** 

Loss of adjacent fields: Softball Field

All other fields across a street


Strongest separation of HS & MS - separated by multiple fields and streets. Jefferson South lot could potentially be shared between both schools







## **TUBMAN & JEFFERSON SCHEDULE**







## **PROJECT TEAM UPDATE**

### Project update on owner directed services

- Environmental Site Assessment, Phase 1
- Arborist Report
- Survey / Topographic Map (including both Jefferson & Humboldt sites)
- Traffic Engineering
- Geotechnical Services RFP
- Contractor Outreach + CM/GC RFP
  - Project team meeting with minority contractor organizations to share project information and learn about how best to engage with member contractors at this early stage of the project
  - RFP being developed to incorporate lessons learned from prior projects and to encourage participation by a diverse cross section of the contractor community





## **PROJECT TEAM UPDATE**

## **Budget & Schedule**

- Modernization/addition and rebuild options
- Schedule & staging scenarios
- High level cost estimates
- Presentation of schedule & cost information at CPC meetings
- Schedule of Submission to F&O, BAC, & BOE



**BOE Master Plan Approval** 



**F&O Master Plan Updates** 



**BAC Updates** 

|          | 2022 |       |     |   |     |   |   |    |     |   |   |   | 2023 |   |        |   |
|----------|------|-------|-----|---|-----|---|---|----|-----|---|---|---|------|---|--------|---|
|          | ост  |       |     |   | NOV |   |   |    | DEC |   |   |   | JAN  |   |        |   |
|          | 1    | 2     | 3   | 4 | 1   | 2 | 3 | 4  | 1   | 2 | 3 | 4 | 1    | 2 | 3      | 4 |
| Planning | 52   |       | - 5 |   |     |   | 7 | 77 | 5   | 7 |   |   | 4384 |   | 120.55 |   |
| Design   |      | (4.8) |     |   |     |   |   |    |     |   |   |   |      |   |        |   |





## **PROJECT TEAM UPDATE**

## **Land Use Update**

- The JHS design will be reviewed for Land Use approval by the Historic Landmarks Commission later next year, after significant public input
- PPS has a DAR [Design Advice Request] meeting with Landmarks to initiate discussions about JHS with this decision body.
- Expect to see a sign like this at the site in a few weeks
   it's a public meeting and you're welcome to attend!







## **COMMENTS**